

Leveraging National Data to Jumpstart Your Broadband Plan

February 15, 2017
BroadbandUSA Practical Conversations



Leveraging National Data to Jumpstart Your Broadband Plan

Speakers:

- Rafi Goldberg, Policy Analyst, Office of Policy Analysis and Development, National Telecommunications and Information Administration
- Steven Rosenberg, Chief Data Officer, Wireline Competition Bureau, Federal Communications Commission
- Robert Ballance, Presidential Innovation Fellow, Lead Architect, Community Connectivity Initiative Application

Moderators:

- Karen Archer Perry, Senior Policy Analyst, BroadbandUSA
- Emy Tseng, Senior Policy Analyst, BroadbandUSA





Using Computer and Internet Use Survey Data

Current Population Survey Computer and Internet Use Supplement and American Community Survey

February 15, 2017

Rafi Goldberg

Policy Analyst

Office of Policy Analysis and Development

Two Sources of Federal Survey Data

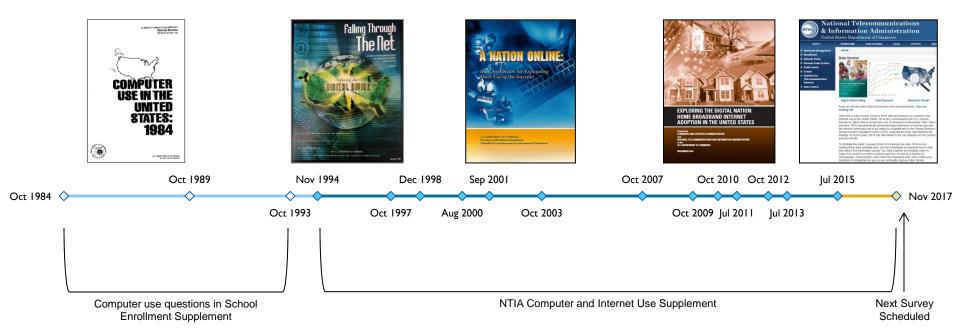
- Current Population Survey Computer and Internet Use Supplement (CPS Supplement)
- American Community Survey (ACS)



Current Population Survey

- 40 million interviews (so far)
- > 50,000 interviews per cycle
- Survey includes people ages 3 and over
- Statistically significant at state and national level







Some 2015 CPS Supplement Questions

- What about a laptop or notebook? [Do you/Does anyone in this household] use a laptop or notebook computer? (If yes & is multi-person household) Who is that?
- [Do you/Does anyone in this household, including you,] use the Internet at home? (If yes & is multi-person household)
 Who is that?
- What about searching for a job? (If needed) [Do you/Does NAME] use the Internet to search for a job?
- During the past year, [have you/has any member of your household] been affected by an online security breach, identity theft, or a similar crime?
- Would [you/your household] buy home Internet service if it were offered at a lower price?




	hrhhid	huinttyp	hulensec	huprscnt	hurespli	hufinal	huspnish	hetenure
1	000447396109	1	353	1	0	248	-1	-1
2	004651919995	1	98	1	0	246	-1	2
3	004651921477	1	842	1	1	201	-1	1
4	004651921477	1	842	1	1	201	-1	1
5	004659994340	1	807	1	2	201	-1	1
6	004659994340	1	807	1	2	201	-1	1
7	004661992100	2	1424	-1	1	201	-1	1
8	004695935510	1	106	1	0	226	-1	-1
9	004905955122	1	1735	1	2	201	-1	1
10	004905955122	1	1735	1	2	201	-1	1
11	004905955122	1	1735	1	2	201	-1	1
12	004905955122	1	1735	1	2	201	-1	1
13	004905955122	1	1735	1	2	201	-1	1
14	004905955122	1	1735	1	2	201	-1	1
15	004930934569	1	749	1	1	201	-1	1
16	004943911011	1	1305	2	2	201	-1	1
17	004943911011	1	1305	2	2	201	-1	1
18	004943911011	1	1305	2	2	201	-1	1
19	004943911011	1	1305	2	2	201	-1	1
20	004943911011	1	1305	2	2	201	-1	1
21	004956964593	2	490	2	1	201	-1	1
22	004977940195	1	384	1	1	201	-1	1
23	005943493609	1	1430	1	1	201	-1	1
24	005943493609	1	1430	1	1	201	-1	1
25	010690470439	1	3678	1	2	201	-1	1
26	010690470439	1	3678	1	2	201	-1	1
27	010690470439	1	3678	1	2	201	-1	1
28	010690470439	1	3678	1	2	201	-1	1
29	010690470439	1	3678	1	2	201	-1	1
30	011046269009	2	1723	-1	1	201	-1	1
31	016140394609	1	768	1	1	201	-1	1
32	017094566980	1	991	1	1	201	-1	1
33	017094566980	1	991	1	1	201	-1	1
34	031949999909	2	616	-1	1	201	-1	1
35	031949999909	2	616	-1	1	201	-1	1
36	031949999909	2	616	-1	1	201	-1	1
22	045000504034		100		0	220		-



```
foreach q in isPerson isAdult $personVars {
   * pull overall numbers
   svy: mean `q'
   matrix temp = e(b)
   local theStat = temp[1,1]
   local varStats "('theStat')"
   matrix temp = e(V)
   local theStat = sqrt(temp[1,1])
   local varStats "'varStats' ('theStat')"
   svy: total 'q'
   matrix temp = e(b)
   local theStat = temp[1,1]
   local varStats "'varStats' ('theStat')"
   matrix temp = e(V)
   local theStat = sqrt(temp[1,1])
   local varStats "'varStats' ('theStat')"
   foreach z in 'demographics' {
       * pull var by each demographic
       if 'disabilityInDatasetRC' != 0 & "'z'" == "disabil
           local varStats "`varStats' (.) (.) (.) (.)
       else if `incomeInDatasetRC' != 0 & "`z'" == "incom
           local varStats "`varStats' (.) (.) (.) (.)
       else {
           if "'z'" == "ageGroup" {
               count if 'q' != . & ageGroup == 0
if r(N) == 0 { // this is an age 15+ varia
                   local varStats "'varStats' (.) (.) (.)
```



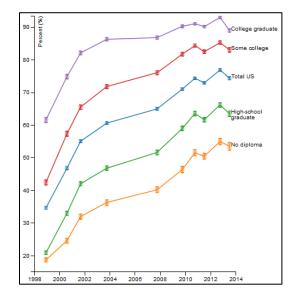


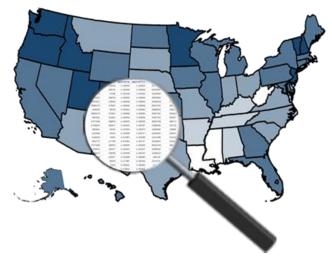


NTIA Data Central

https://www.ntia.doc.gov/data







Digital Nation Blog

Data Explorer

Research Center



Another Data Source: The American Community Survey

- If you thought the CPS was large...
- Best for (relatively) small populations
- Only a few questions
- More information:

https://www.census.gov/acs

https://factfinder.census.gov/

At 1	this house, apartment, or m you or any member of this h	obile h	ome -
owi	n or use any of the followin nputer?	g type:	of No
#7/		165	INU
a D	esktop or laptop		
b. S	martphone		
	ablet or other portable rireless computer		
	ome other type of computer pecify $ ot\!$		
do	this house, apartment, or m you or any member of this h e access to the Internet?	obile h ouseh	ome - old
	Yes, by paying a cell phone internet service provider	compar	y or
	Yes, without paying a cell phor Internet service provider question 11		
	No access to the Internet at a partment, or mobile home question 11		
Do hav	you or any member of this leaccess to the Internet usi	househ ng a -	old
		Yes	No
a. c	ellular data plan for a	165	NO
SI	martphone or other mobile evice?		
	roadband (high speed)		
fi	nternet service such as cable, ber optic, or DSL service estalled in this household?		
C. S	atellite Internet service		
d. d	ial-up Internet service		
e, s	ome other service? pecify service p		
	•		
-			_



NTIA Data Central: https://www.ntia.doc.gov/data

Mailing List: https://www.ntia.doc.gov/data-central-news-and-announcements

Data Help: data@ntia.doc.gov



Website: NTIA.DOC.GOV

Twitter: @NTIAgov

Facebook: Facebook.com/NTIAgov



Using FCC Form 477Broadband Data

February 15, 2017

Steven Rosenberg
Chief Data Officer, Wireline Competition Bureau
Steven.Rosenberg@fcc.gov



Overview of FCC broadband-data collection via Form 477

		Characteristics of data collected		
Data type	What we collect	Fixed broadband	Mobile broadband	
Deployment data	Areas where providers can or do offer service	 Public Census block Consumer vs. business Technology deployed Max. advertised down/up 	 (Mostly) Public Geospatial polygons (mapping data) Technology deployed Min. advertised down/up Spectrum 	
Subscription (connection) data	The number of connections	 (Mostly) confidential Census tract Consumer vs. business Technology in use Subs per advertised speed 	 (Mostly) Confidential State Subs per advertised speed	





FCC Form 477 broadband-data resources

data specification, FAQ and

Form 477 resources (including https://www.fcc.gov/general/form-477-resources-filers

glossary of terms)

Fixed-broadband deployment https://www.fcc.gov/general/broadband-deployment-data-fcc-

data form-477

data

Mobile-broadband deployment https://www.fcc.gov/mobile-deployment-form-477-data

Internet Access Services Report https://www.fcc.gov/reports-research/reports/internet-access-

(including links to maps) <u>services-reports/internet-access-services-reports</u>

connection data: Additional Form

Aggregated fixed-broadband https://www.fcc.gov/general/fcc-form-477-additional-data

477 data

Broadband Progress Report (go to website to find the latest)

FCC Maps https://www.fcc.gov/maps/





BroadbandUSA Connectivity Initiative: Data

February 15, 2017

Robert A. Ballance, Ph.D.

BroadbandUSA/NTIA

White House Presidential Innovation Fellow

All visualizations shown in this slide deck have been prepared for use in the BroadbandUSA Connectivity Initiative

Cooking With Data

Bread

- Flour
- Water
- Yeast
- Salt
- Technique and Practice
- Menu Planning

Data Analysis & Visualization

- Data
- Base Maps or Charts
- Geographical Boundaries
- Judgement
- Data means little without the story it tells



It's Best if you Have Good Ingredients and Friends

- Many sources of Open Data relevant to Broadband Planning
 - US Census (Statistics and Geographic Information)
 - FCC (477, Adoption, Cellular, ...)
 - Digital Nation (Digital usage from a biennial survey)
- Lots of folks have the basic knowledge, or want to learn the basics, of data visualization and GIS. Look to:
 - Community Anchor Institutions
 - Meetups
 - Maker Spaces
 - High Schools



And a Well-equipped Kitchen

- Excel and Access allow early explorations, but might not scale
- Free and Open Source Tools support "industrial-strength" ideas
 - -R
 - PostGIS
 - Web Libraries (e.g. the Leaflet package)
- Map Sources
 - Google, Stamen, Open Street Map, ...
- Commercial Services allow you to trade cost for ease of use
 - ArcGIS



Data Sources used in the CCI Tool

- Federal Communications Commission 477 provider data (June 2015)
- FCC 477 data, summarized to adoption levels by FCC
- U.S. Census Digital Nation Supplement to Current Population Survey with additional Internet questions (NTIA, July 2015)
- U.S. Census Current Population Estimate (2015)
- U.S. Census American Community Survey (ACS 5-year data)
- U.S. Census American Community Survey (ACS 1-year data, contains Internet usage information for selected communities)
- U.S. Census Business Survey (2012, latest)
- U.S. Census 2010 Survey





Sometimes Tables are Sufficient

Speed Down/Up	Number of Consumer Providers
Any/Any	16
4/1	11
10/1	10
25/3	5
10/10	6
100/10	3

Number of providers in Washington County, ME FCC 477 Data





Sometimes a Map is Best

- Washington County, Maine
- Base Map: Google Maps
- Boundaries: Census "TigerLine" GIS data







Working from Home

Base Map: Google Maps

+

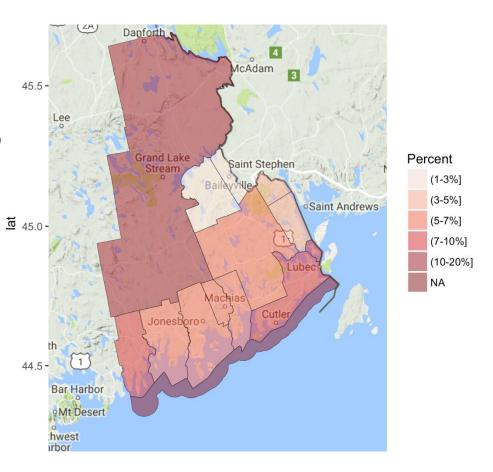
Boundaries: Census "TigerLine"
 Tract Boundaries

+

Data: Census API Call

+

Match Data to Tract Boundaries







Inside a Web API Call – just a long phone number...

http://api.census.gov/data/2010/sf1?get=P0010001&for=tract:*&in=state.23+county:029&key=yourkey

Census Key – It's Free!

- When I past the API URL into my browser, I see:
- [["P0010001","state","county","tract"],
 ["2679","23","029","955100"],
 ["1566","23","029","955300"],

API: Application Program Interface







Subscription at 10/1

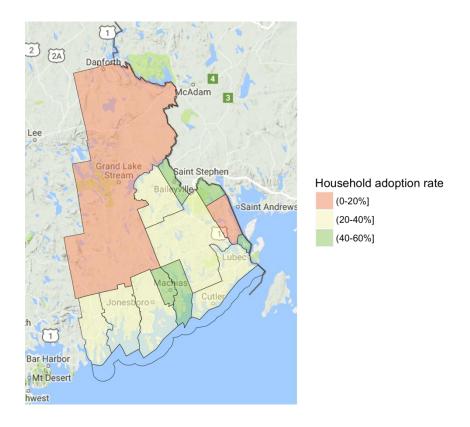
Base Map: Google Maps

+

Boundaries: Census "TigerLine"
 GIS data

+

- Data: FCC Subscription Data
 - These can get BIG!

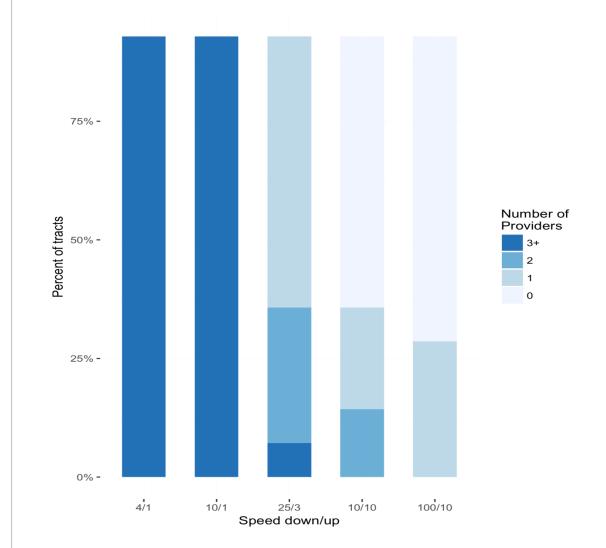






Deployment

- Tract Level
- Percent of tracts
 having 0, 1, 2, or 3+
 providers at
 selected speeds
- FCC 477 Data





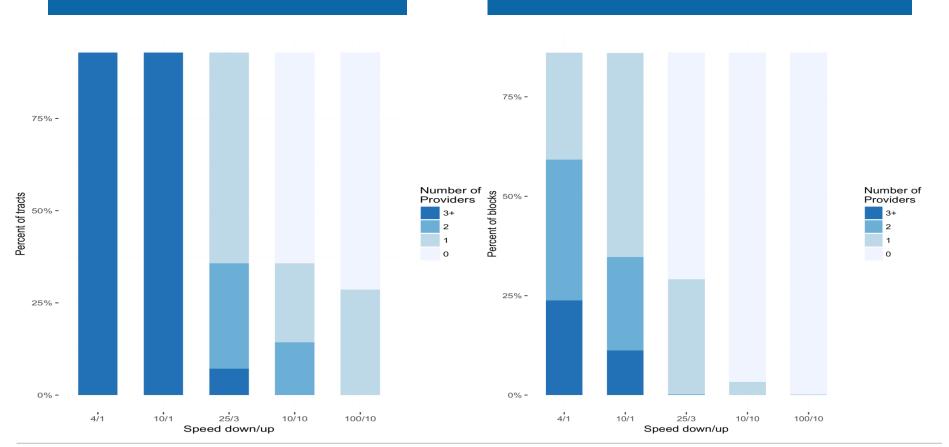


Context is important!

Tract Level

A Census <u>tract</u> consists of many <u>blocks</u>. Service to one block in a tract indicates service to the tract.







Tips for Cooking with Data

- Start small
- 2. Do one example from the web
- 3. Learn as you go
- 4. Find friends: schools, maker spaces, meetups
- Get more adventuresome!

There's a world of data waiting for you!!

Census Key: http://api.census.gov/data/key_signup.html

And all those links from Rafi or Steve!



Leveraging National Data to Jumpstart Your Broadband Plan

Speakers:

- Rafi Goldberg, Rgoldberg@NTIA.doc.gov
- Steven Rosenberg, Steve.Rosenberg@FCC.gov
- Robert Ballance, Robert.Ballance@PIF.gov

Moderators:

- Karen Archer Perry, Kperry@NTIA.doc.gov
- Emy Tseng, Etseng@NTIA.doc.gov



BroadbandUSA Practical Broadband Conversations: Overview of Federal Funding For Your Broadband Needs

- March 15, 2:00 pm 3:00 pm ET
- This webinar will provide an overview of the federal programs that provide funding for broadband planning, infrastructure deployment, research, public computer access and digital literacy programs.
 - Scott D. Woods, Broadband USA, Director of Technical Assistance
 - Don Williams, BroadbandUSA, Senior Broadband Development Officer
 - Sandeep Taxali, BroadbandUSA, Senior Broadband Development Officer
- https://attendee.gotowebinar.com/register/1065633853917153026

